SPATIAL REASONING RUELS IN MULTIMEDIA MANAGEMENT SYSTEMS

JOHN Z. LI, M. TAMER ÖZSU, and DUANE SZAFRON Department of Computing Science University of Alberta Edmonton, Alberta, Canada T6G 2H1

In this paper we consider various spatial relationships that are of general interest for retrieving data from multimedia databases. We present a unified representation of spatial objects for both topological and directional relations. Such a representation is based on Allen's temporal interval algebra. We also present a set of spatial inference rules, which allow us to make heterogeneous spatial relation deductions from existing directional and topological relations. For example, if we know A north of B, B overlap with C, and C north of D, then we derive A above D. Since all the rules are propositional Horn clauses, they can be easily integrated into any multimedia database by using either a simple inference engine or a lookup table.

1 Introduction

Representation and processing of spatial relationships are important characteristics of multimedia information systems. A major focus of recent research has been on the design of sound and complete reasoning systems¹⁻⁷ because spatial reasoning forms a vital part of spatial query languages. A spatial inference engine within a multimedia database management system (MMDBMS) can support spatial analysis without transforming any spatial knowledge into the domain of underlying coordinates and point-region representations. Two major kinds of spatial relations have been extensively studied: directional relations such as *left, above, south*, and topological relations such as *inside, overlap*.

Qualitative spatial reasoning is necessary because the common-sense reasoning which humans apply to spatial issues is generally qualitative. For example, in most cases we are only interested in whether object A is north of object B, instead of whether object A has the same longitude, but smaller latitude than object B. High-precision quantitative measurements are of limited use in these cases. Once we have many objects in our database, it is very expensive, if not impossible, to store all the spatial relations among them. In fact some relations may rarely be used because of lack of interest from users. A straightforward approach to attacking this problem is to explicitly store the most frequently used spatial relations and generate rarely used relations on demand. This strategy needs generalized spatial representations to convey the existing spatial knowledge and such representations should support easy computation by a spatial reasoning (inferencing) engine.

Logic-based representations are used for qualitative spatial reasoning since they provide a natural and flexible way to represent spatial knowledge³. Such representations usually have well defined semantics and easily understood inference rules which can be integrated into any deductive system. Several researchers^{8,9} have suggested that Allen's temporal interval algebra¹⁰ could be used to represent spatial relationships among objects. However, to the best of our knowledge, very few attempts^{6,11} have been made to reason about heterogeneous (both directional and topological) relationships using this temporal interval algebra. In those very few attempts, the directional relations are restricted to: *north, south, west* and *east*. This is certainly not sufficient since other directional relations such as *southwest, northeast,* etc. are frequently used in daily life. However, the complexity of reasoning rules increases dramatically even when only a few new directional relations are added.

In this paper we introduce a unified representation of spatial relationships for multimedia objects. The unified representation is based on Allen's temporal interval algebra¹⁰ and defines both topological and directional relations. We extend the above-mentioned four directional relations to twelve directional relations (adding *southwest, southeast, northwest, northeast, left, right, above, below*). We introduce a set of rules to deduce other heterogeneous relations from the existing directional and topological relations. For example, if we know A north of B, B overlap with C, and C north of D, then we can deduce A above D. The correctness proof of all the inference rules can be found in¹². Since all the rules are propositional Horn clauses, they can be easily integrated into any multimedia database by either using an inferencing engine or using a lookup table.

The remainder of this paper is organized as follows. In Section 2 we discuss related spatial representation and reasoning work. In Section 3 we introduce the temporal interval algebra and give complete definitions of the directional and topological relations. All the inference rules are discussions in Section 4. We discuss how the inference rules may be used in multimedia applications in Section 5 and give our conclusions in Section 6.

2 Related Work in Spatial Reasoning

Egenhofer 13 points out that there are eight fundamental topological relations that can hold between two planar regions. These relations are computed by

 $[^]a {\rm Some}\ {\rm systems}\ {\rm use}\ above,\ below,\ left\ {\rm and}\ right\ {\rm to}\ {\rm represent\ those\ four\ directional\ relations}\ {\rm respectively}.$

four intersections over the concepts of *boundary* and *interior* of pointsets between two regions embedded in a two-dimensional space. For example, let A^0 and B^0 be the interiors of objects A and B respectively and ∂A and ∂B be the boundaries of A and B respectively, then the combinations of intersections $(A^0 \cap B^0, A^0 \cap \partial B, \partial A \cap B^0, \partial A \cap \partial B)$ between interiors and boundaries form a set of topological relations. These four intersections result in eight topological relations.

Papadias et al. 3,5,7 assume a construction process that detects a set of special points, called *representative points*, in an image. Every spatial relation in the modeling space can be defined using only the representative points. Two kinds of representative points are considered: *directional representative points*, which are used to define directional relations, and *topological representative points*, which are used to define topological relations. For example, some possible directional representative points can be the centroid of an object, the lower-left and upper-right corners of an object's minimum bounding rectangle, or a reference to a known object. Therefore, in the case of using two representative points, the directional relations between objects can be defined as intervals which may facilitate the retrieval of spatial objects from a database using an R-tree based indexing mechanism⁵. Their topological reasoning work is based on Egenhofer's eight topological relations in two dimensional space.

A sound and complete spatial reasoning system is presented in 2 . The soundness and completeness require that each object be *connected*, which means that the object does not have disjoint parts. A set of generalized inference rules are defined without relying on particular internal data representations. Therefore, a user can choose any spatial representation and still use the rules. The spatial inference engine can be easily integrated into a spatial DBMS. However, a serious drawback of this inference system is its low expressive power. There are only four directional relations (left, right, above and below) and three topological relations (inside, outside and overlap) in two dimensional space. In three dimensional space, two additional relations (front and behind) are considered. Therefore, the application domain of such a system is very restrictive.

Sharma and Flewelling⁶ propose a heterogeneous (including both topological and directional relations) reasoning system. A canonical model incorporating Allen's interval relations are used, which results in a powerful heterogeneous reasoning mechanism. The spatial objects are approximated by their minimum bounding rectangles and the topological and directional relations are mapped onto interval relations. They defined a *composition* of spatial relations as an inference mechanism that permits the derivation of a spatial relation between two objects based on their relation with a common object. Compositions are performed using the composition table for interval relations. The results of the compositions are then reverse mapped onto directional relations. The system has similar capabilities to the system in ². Problems of this model are the simple (only four) directional relations considered and the inference rules restricted to one pattern: directional \wedge topological \wedge directional. For example, A west of $B \wedge B$ meets $C \wedge C$ west of D implies A west of D.

Nabil et al.¹¹ propose a two dimensional projection interval relationship (2D-PIR) to represent spatial relationships based on Allen's interval algebra and Egenhofer's 4-intersection formalism. Then a graph representation for pictures based on 2D-PIR can be constructed. This work concentrates on defining an efficient algorithm for picture matching. Abdelmoty et al. ¹⁴ extend Egenhofer's 4-intersection formalism to represent orientational relations. The orientational relations always require a reference object called an *origin* to establish a spatial relation. Each object's bounding rectangle together with four lines extending from the corners of the rectangle are used to divide the space external to the object into four semi-infinite areas. The directional relations between two objects are defined using the intersections of the components of these areas. This research reveals that the closer the objects are, the stronger the dependency between the different spatial types of relations. Hernández¹⁵ defines the composition of topological and directional relations taken together with the result being pairs of topological/directional relations. Composition is accomplished using *relative topological orientation nodes* as a store for the intermediate results and allows inferences such as if A disjoint/right B, B disjoint/right-back C then A disjoint/right or disjoint/right-back C. This work is extended in ¹⁶ to handle composition of distance and directional relations.

3 Mapping from Intervals into Heterogeneous Spatial Relations

It is common to use object approximations to index the data space for efficient querying and retrieval in multimedia databases ⁵. Depending on the application domain, there are several options in choosing object approximations. Minimum Bounding Rectangles (MBRs) have been used extensively to approximate objects because they need only two points for their representation. While MBRs demonstrate some disadvantages when approximating non-convex or diagonal objects, they are the most commonly used approximations in spatial applications. Hence, we use MBRs to represent objects in our system.

3.1 The Temporal Interval Algebra

Allen¹⁰ gives a temporal interval algebra (Table 1) for representing and reasoning about temporal relations between events represented as intervals. The elements of the algebra are sets of the seven basic relations and their inverses that can hold between two intervals.

Relation	Symbol	Inverse	Meaning
A before B	b	bi	AAA BBB
A meets B	m	mi	AAABBB
A overlaps B	0	oi	AAA BBB
A during B	d	di	AAA BBBBB
A starts B	s	si	AAA BBBBB
A finishes B	f	fi	AAA BBBBB
A equal B	e	е	AAA BBB

Table 1: 13 Temporal Interval Relations

The temporal interval algebra is essentially topological relations in one dimensional space enhanced by the distinction of the order of the space. A 2D space is usually represented by two orthogonal axes, x and y. An object approximated by an MBR can be represented by two points (such as lower left corner and top right corner). These two points can be projected onto the x and y axes and each projection can be seen as an interval. It is obvious that the MBRs approximation is the ideal technique to capture topological relations if the interval algebra is used.

3.2 Definitions of Spatial Relations

In this subsection we introduce a unified representation, based on interval relations, to capture both directional and topological relations between spatial objects. We consider 12 directional relations and 5 topological relations in our system and they are classified into the following three categories:

- strict directional relations: north, south, west, and east;
- *mixed directional relations*: northeast, southeast, northwest, and south-west;
- positional directional relations: above, below, left, and right.

Relation	Meaning	Definition
A ST B	South	$A_x \{ d, di, s, si, f, fi, e \} B_x \land A_y \{ b, m \} B_y$
$A \operatorname{NT} B$	North	$A_x \{ d, di, s, si, f, fi, e \} B_x \land A_y \{ bi, mi \} B_y$
A WT B	West	A_x {b, m} $B_x \wedge A_y$ {d, di, s, si, f, fi, e} B_y
$A \to B$	East	$A_x \{ \text{bi, mi} \} B_x \land \bar{A}_y \{ \text{d}, \text{di, s, si, f, fi, e} \} \bar{B}_y$
A NW B	Northwest	$(A_x \{b, m\} B_x \land A_y \{bi, mi, oi\} B_y) \lor (A_x \{o\} B_x \land A_y \{bi, mi\} B_y)$
$A \operatorname{NE} B$	Northeast	$= (A_x \{ \text{bi}, \text{mi} \} B_x \land A_y \{ \text{bi}, \text{mi}, \text{oi} \} B_y) \lor (A_x \{ \text{oi} \} B_x \land A_y \{ \text{bi}, \text{mi} \} B_y)$
A SWB	Southwest	$\left(A_{x}\left\{\mathbf{b},\mathbf{m}\right\}B_{x}\wedge A_{y}\left\{\mathbf{b},\mathbf{m},\mathbf{o}\right\}B_{y}\right)\vee\left(A_{x}\left\{\mathbf{o}\right\}B_{x}\wedge A_{y}\left\{\mathbf{b},\mathbf{m}\right\}B_{y}\right)$
A S E B	Southeast	$-(A_x \{\mathrm{b},\mathrm{m}\} B_x \land A_y \{\mathrm{b},\mathrm{m},\mathrm{o}\} B_y) \lor (A_x \{\mathrm{oi}\} B_x \land A_y \{\mathrm{b},\mathrm{m}\} B_y)$
$A \operatorname{LT} B$	Left	$A_x \left\{ \mathrm{b},\mathrm{m} ight\} B_x$
$A \operatorname{RT} B$	Right	$A_x \{ bi, mi \} B_x$
$A \operatorname{BL} B$	Below	A_y {b, m} B_y
A ABB	Above	A_y {bi, mi} B_y
$A \to Q B$	Equal	$A_x \{e\} B_x \land A_y \{e\} B_y$
$A \operatorname{IN} B$	Inside	$A_x \{d\} B_x \land A_y \{d\} B_y$
$A \operatorname{CV} B$	Cover	$(A_x \{\mathrm{di}\} B_x \land A_y \{\mathrm{fi}, \mathrm{si}, \mathrm{e}\} B_y) \lor (A_x \{\mathrm{e}\} B_x \land A_y \{\mathrm{di}, \mathrm{fi}, \mathrm{si}\} B_y) \lor$
		$\left(A_x\left\{\mathrm{fi},\mathrm{si}\right\}B_x\wedge A_y\left\{\mathrm{di},\mathrm{fi},\mathrm{si},\mathrm{e}\right\}A_y\right)$
$A ext{ OL } B$	Overlap	$A_x \left\{ \mathrm{d}, \mathrm{d}\mathrm{i}, \mathrm{s}, \mathrm{s}\mathrm{i}, \mathrm{f}, \mathrm{f}\mathrm{i}, \mathrm{o}, \mathrm{o}\mathrm{i}, \mathrm{e} ight\} B_x \wedge A_y \left\{ \mathrm{d}, \mathrm{d}\mathrm{i}, \mathrm{s}, \mathrm{s}\mathrm{i}, \mathrm{f}, \mathrm{f}\mathrm{i}, \mathrm{o}, \mathrm{o}\mathrm{i}, \mathrm{e} ight\} B_y$
$A \to B$	Externally	$(A_x \{\mathbf{m}, \mathbf{m}\} B_x \land A_y \{\mathbf{d}, \mathbf{d}, \mathbf{s}, \mathbf{s}, \mathbf{f}, \mathbf{f}, \mathbf{o}, \mathbf{o}, \mathbf{m}, \mathbf{m}, \mathbf{e}\} B_y) \lor$
	Connected	$(A_x \{ d, di, s, si, f, fi, o, oi, m, mi, e\} B_x \land A_y \{ m, mi \} B_y)$
A DJ B	Disjoint	$A_x \{ \mathbf{b}, \mathbf{b} \} B_x \lor A_y \{ \mathbf{b}, \mathbf{b} \} B_y$

Table 2: Directional and Topological Relation Definitions

The definitions of these relations in terms of Allen's temporal algebra are given in Table 2. We use A, B, etc. to represent arbitrary spatial objects and their projected intervals on the x and y axes are denoted as A_x and A_y respectively. \wedge and \vee are the standard logical AND and OR operators, respectively. The notation $\{\}$ is used to substitute the \vee operator over interval relations. For example A_x {b, m, o} B_x is equivalent to A_x b $B_x \vee A_x$ m $B_x \vee A_x$ o B_x .

In the context of using the MBR approximation, Egenhofer's eight topological relations can be reduced. Among the eight topological relations there are two inverse relations: covers vs covered_by and inside vs contains. This brings the number of our topological relations down to six without reducing the expressiveness. Fewer relations certainly result in a simpler system and less computation costs for reasoning. We use **EC** to denote that two objects are externally connected. This relation is usually denoted by the *meet* topological relation. The reason for avoiding *meet* is to distinguish this relation from the temporal algebra's *meet* relation. All six topological relations are defined in the last part of Table 2.

Figure 1 shows all the cases of A northwest of B ($A \ NW B$). Since the definition of northwest is $A \ NW B \equiv (A_x \{b, m\} B_x \land A_y \{bi, mi, oi\} B_y) \lor (A_x \{o\} B_x \land A_y \{bi, mi\} B_y)$, we may have following three cases:

• If A_x is before B_x $(A_x \{b\} B_x)$, A_y can be after, met by, or overlapped by B_y $(A_y \{bi, mi, oi\} B_y)$. These cases correspond to (a), (b), and (c)

of Figure 1 respectively.

- If A_x meets B_x $(A_x \{\mathbf{m}\} B_x)$, A_y can be after, met by, or overlapped by B_y $(A_y \{\mathbf{bi}, \mathbf{mi}, \mathbf{oi}\} B_y)$. These cases correspond to (d), (e), and (f) of Figure 1 respectively.
- If A_x overlaps with B_x $(A_x \{o\} B_x)$, A_y can only be either after or met by B_y $(A_y \{bi, mi\} B_y)$. These cases correspond to (g), and (h) of Figure 1 respectively.

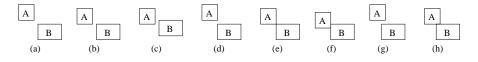


Figure 1: All the Cases of NW

Figure 2 shows all the topological relations. While any two spatial objects always have a topological relation, they may not have any directional relation. For instance, consider objects A and B in the case of A OL B in Figure 2. A and B have no any directional relation. This coincides with our intuition about spatial objects.

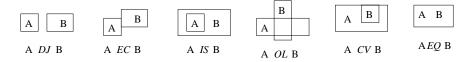


Figure 2: Definitions of Topological Relations

The definition of A above B (A $ABB \equiv A_y \{bi, mi\} B_y$) requires that A's projection on the y-axis is greater than or equal to B's projection on the y-axis. The above relation includes A north of B (A NTB) because A north of B requires A's projection on the y-axis to be greater than or equal to B's projection on the y-axis and some restrictions on the x-axis projections. Furthermore, the above relation includes part of A northwest of B (A NWB) because the requirement of A's projection on the y-axis greater than or equal to B's projection on the y-axis is implied in some cases of relation northwest. Similarly, the above relation includes part of A northeast of B (A NEB) for the same reason.

In our definition, if two objects overlap, they do not have any directional relation. This is certainly an arguable definition. Let us look at Figure 3. It is natural to say A northwest of B in (a) and A west of B in (c). However, it may not be reasonable to claim that these relations still hold in cases (b) and (d) respectively. The problem comes from the representation of the temporal interval algebra which does not distinguish the degree of the overlap regions in these cases. All overlaps are treated the same. Even worse, in Figure 3(e) Aand B do not have a clear directional relation. This may not be satisfactory in some applications.

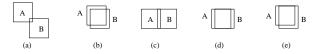


Figure 3: Some Non-directional Spatial Cases

Nevertheless, using the interval algebra to capture both directional and topological relations of spatial objects can offer more information about spatial relations than traditional methods ¹¹; in other words, it has greater expressive power. Adopting such an interval algebra is especially attractive in multimedia objectbase systems, compared to GIS and image systems, because many multimedia systems already support Allen's temporal algebra in their temporal models. Hence, no special treatment is required for spatial intervals from an implementation point of view.

4 Rules

Rules have been extensively used in knowledge representation and reasoning within the computer science area, especially in artificial intelligence. This is because rules are easy to understand and they can be efficiently implemented. We use rules to infer new spatial knowledge from existing knowledge. Before introducing the spatial inference rules, we define two more notations. If relation x implies relation y, we denote it by $x \Rightarrow y$. Also if $x \Rightarrow y$ and $y \Rightarrow x$, we denote it by $x \Leftrightarrow y$.

Rule 1 (Reflexivity) The following topological relations are reflexive: $A \in Q A$ $A \cup L A$.

Rule 2 (Symmetry) The following topological relations are symmetric:

 $A = Q B \Leftrightarrow B = Q A \qquad A \cup B \Leftrightarrow B \cup A \qquad A = C B \Leftrightarrow B = C A$ $A \cup B \Leftrightarrow B \cup A \qquad A = C B \Leftrightarrow B = C A$

Rule 3 (Inverse Property) The following directional relations are inverses of each other:

$A \; \texttt{NT} B \Leftrightarrow B \; \texttt{ST} A$	$A \operatorname{\mathtt{NE}} B \Leftrightarrow B \operatorname{\mathtt{SW}} A$	$A \ \mathtt{NW} B \Leftrightarrow B \ \mathtt{SE} A$
$A \to B \Leftrightarrow B \ WT A$	$A \operatorname{LT} B \Leftrightarrow B \operatorname{RT} A$	$A \texttt{AB} B \Leftrightarrow B \texttt{BL} A$.

- **Rule 4** (Transitivity) Let $\theta \in \{NW, NE, SW, SE, LT, RT, AB, BL, IN, EQ\}$ then $A\theta B \wedge B\theta C \Rightarrow A\theta C$.
- Rule 5 (Implication) Some relations imply other relations:
 - $A \text{ IN } B \Rightarrow A \text{ OL } B \qquad A \text{ CV } B \Rightarrow A \text{ OL } B \qquad A \text{ EQ } B \Rightarrow A \text{ OL } B$

 $A \text{ NT } B \Rightarrow A \text{ AB } B \qquad A \text{ ST } B \Rightarrow A \text{ BL } B$

 $A \text{ WT } B \Rightarrow A \text{ LT } B \qquad A \text{ ET } B \Rightarrow A \text{ RT } B.$

Rule 6 The relationships between $\{IN, CV\}$ and $\{OL, DJ\}$ are:

 $A \operatorname{IN} B \land A \operatorname{OL} C \Rightarrow B \operatorname{OL} C \qquad A \operatorname{IN} B \land B \operatorname{DJ} C \Rightarrow A \operatorname{DJ} C$

 $A CV B \land B OL C \Rightarrow A OL C \qquad A CV B \land A DJ C \Rightarrow B DJ C.$

The first formula indicates that if A is *inside* of B and A overlaps C, then B overlaps C, while the second formula indicates that if A is *inside* of B and A is *disjoint* from C, then A is *disjoint* from C. We have similar cases for the relation cover (CV).

Rule 7 This rule indicates relationships between topological relation $\{IN, CV\}$ and the positional directional relations $\{LT, RT, AB, BL\}$. Suppose $A \subseteq \{IT, PT, AB, PL\}$ there

 $\theta \in \{ LT, RT, AB, BL \}$ then

 $A \operatorname{IN} B \wedge B \theta C \Rightarrow A \theta C \qquad A \operatorname{CV} B \wedge A \theta C \Rightarrow B \theta C.$

Rule 8 This rule indicates relationships between topological relations {IN, CV} and the strict directional relations {ST, WT, NT, ET}:

$A \texttt{IN} B \land B \texttt{ST} C \Rightarrow A \texttt{BL} C$
$A \operatorname{IN} B \wedge B \operatorname{ET} C \Rightarrow A \operatorname{RT} C$
$A \operatorname{CV} B \land A \operatorname{ST} C \Rightarrow B \operatorname{BL} C$
$A \operatorname{CV} B \wedge A \operatorname{ET} C \Rightarrow B \operatorname{RT} C.$

Rule 9 Suppose $\theta \in \{LT, RT, AB, BL\}$. The relationships between OL and $\{LT, RT, AB, BL\}$ are

 $A\theta B \wedge B \operatorname{OL} C \wedge C\theta D \Rightarrow A\theta D.$

This rule captures the interaction between the *overlap* (OL) relation and the positional directional relations. For example, from A left of B, B overlap C, and C left of D we can deduce A left of D.

Rule 10 The relationships between OL and {ST, WT, NT, ET} are

 $A \text{ NT } B \land B \text{ OL } C \land C \text{ NT } D \Rightarrow A \text{ AB } D$ $A \text{ WT } B \land B \text{ OL } C \land C \text{ WT } D \Rightarrow A \text{ LT } C$ $A \text{ ST } B \land B \text{ OL } C \land C \text{ ST } D \Rightarrow A \text{ BL } C$ $A \text{ ET } B \land B \text{ OL } C \land C \text{ ET } D \Rightarrow A \text{ RT } C$. This rule captures the interaction between the overlap (OL) relation and the strict directional relations. If we have A north of B, B overlap C, and C northof D, then we can deduce A above D. Note that we cannot deduce A north of D, which appears to hold intuitively. Consider Figure 4 where both (a) and (b) satisfy formula one of Rule 10. In Figure 4(a) we conclude A north of D. However, in Figure 4(b) we cannot conclude A north of D since A northeastof D. This is because the strict and mixed directional relations are exclusive. That is, at most one can hold between any two objects.

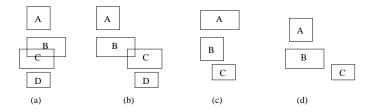


Figure 4: Relations north and overlap only imply relation above

$\{\mathtt{ST}, \mathtt{WT}, \mathtt{NT}, \mathtt{ET}\} \text{ and } \{\mathtt{NW}, \mathtt{NE}, \mathtt{SW}, \mathtt{SE}\}:$
$A \text{ nt } B \land B \text{ ne } C \Rightarrow A \text{ ab } C$
$A \operatorname{ST} B \land B \operatorname{SE} C \Rightarrow A \operatorname{BL} C$
$A \: \texttt{WT} \: B \land B \: \texttt{SW} \: C \Rightarrow A \: \texttt{LT} \: C$
$A \operatorname{ET} B \wedge B \operatorname{SE} C \Longrightarrow A \operatorname{RT} C.$

This rule captures the interactions between strict directional relations and mixed directional relations and indicates that the resulting relation is a positional directional relation. For example, if A is north of B and B is northwest of C, then A is above B. Note we cannot be certain whether A north of C or A northwest of C, although we know one of them is true. This is demonstrated in (c) and (d) of Figure 4.

Rule 12 The relationships between	$\{NW, NE, SW, SE\}$ and $\{ST, WT, NT, ET\}$ are
$A \operatorname{\sf NW} B \wedge B \operatorname{\sf NT} C \Rightarrow A \operatorname{\sf AB} C$	$A \text{ ne } B \land B \text{ nt } C \Rightarrow A \text{ ab } C$
$A \verb"SW" B \land B \verb"ST" C \Rightarrow A \verb"BL" C$	$A \operatorname{SE} B \wedge B \operatorname{ST} C \Rightarrow A \operatorname{BL} C$
$A \operatorname{\sf NW} B \wedge B \operatorname{\sf WT} C \Rightarrow A \operatorname{\sf LT} C$	$A \verb"SW" B \land B \verb"WT" C \Rightarrow A \verb"LT" C$
$A \; \texttt{NE} B \land B \; \texttt{ET} C \Rightarrow A \; \texttt{RT} C$	$A \operatorname{SE} B \wedge B \operatorname{ET} C \Rightarrow A \operatorname{RT} C.$
	D I II I <i>L L L L L L L L L L</i>

These are the same relationships as **Rule 11** but with different orders of the directional relations.

Rule 13 The relationships between {LT, RT, AB, BL} and

{ST, WT, NT, ET, NW, NE, SW, SE} are

 $A \operatorname{LT} B \wedge B \{ \operatorname{WT}, \operatorname{NW}, \operatorname{SW} \} C \Rightarrow A \operatorname{LT} C \qquad A \operatorname{RT} B \wedge B \{ \operatorname{NE}, \operatorname{ET}, \operatorname{SE} \} C \Rightarrow A \operatorname{RT} C$

 $A \text{ AB } B \land B \{ \text{NE, NT, NW} \} C \Rightarrow A \text{ AB } C \qquad A \text{ BL } B \land B \{ \text{SE, ST, SW} \} C \Rightarrow A \text{ BL } C.$ This rule captures the interactions between positional directional relations and other directional relations.

Rule 14 Suppose $\theta \in \{LT, RT, AB, BL\}$. The relationships between EC and $\{LT, RT, AB, BL\}$ are

 $A\theta B \wedge B \in C \wedge C\theta D \Rightarrow A\theta D.$

This rule captures the interactions between the externally connected relation and the positional directional relations. Suppose A left of B, B externally connected to C, and C left of D, this rule allows us to infer that A left of D. Rule 15 The relationships between EC and {ST, WT, NT, ET} are

 $A \text{ nt } B \land B \text{ ec } C \land C \text{ nt } D \Rightarrow A \text{ ab } D \qquad A \text{ st } B \land B \text{ ec } C \land C \text{ st } D \Rightarrow A \text{ bl } D$

 $A \text{ WT } B \wedge B \text{ EC } C \wedge C \text{ WT } D \Rightarrow A \text{ LT } D$ $A \text{ ET } B \wedge B \text{ EC } C \wedge C \text{ ET } D \Rightarrow A \text{ RT } D$. This rule shows the interactions between the *externally connected* relation and the strict directional relations.

5 Applications

We have witnessed an increasing interest in multimedia technology in recent years. In particular, image and video databases have received enormous attention. One important aspect of image and video databases is the spatial relations between objects. A query subsystem is usually provided to support efficient image or video retrievals based on user queries. In reality, user queries usually contain spatial constraints or relations which must be satisfied when the results are returned to users. How can our spatial inference rules be used to retrieve data from an MMDBMS? Since all the rules are propositional Horn clauses, we claim that they can be easily integrated into any MMDBMS by either using a logic language with a simple inference engine (like DATALOG and LDL^{17,18}) or by using a lookup table. In terms of spatial properties, there is not much difference between a video and an image database. Therefore, we restrict our discussion to image databases only. We assume that there exists an image database with an image processing subsystem which is able to extract image features, such as salient objects, events, spatial relations between objects etc. Intuitively, a salient object is a semantic entity contained in the image which is meaningful in the application domain¹⁹. For example, at the physical representation level (e.g., bitmap), a salient object is defined as a subset of the image pixels. This subsystem is doing image preprocessing and generates all the information for building image indexes within the database.

Let us consider a locomotive image example as shown in Figure 5. Suppose the salient objects are the cab (cab), the window (window), the left big wheel (lbw), the right big wheel (rbw), the left small wheel (lsw), the right small wheel (rsw), the smokestack (smokestack), and the body (body). From the image, we have the spatial relations: {window IN cab, cab DJ lbw, cab LT body, cab AB lbw, body EC rbw, body NW rsw, body NT rbw, smokestack NE body, lbw WT rbw, rbw WT lsw}

The following interesting spatial relations can be derived:

- Since the cab is to the left of the body and the body is to the northwest of the right small wheel (cab LT body \land body NWrsw), we can derive that the cab is to the left of the right wheel (cab LT rsw) by **Rule 13**.
- Since the window is inside the cab and the cab is disjoint from the left

big wheel (window $IN cab \land cab DJ | bw$), we can derive that the window is disjoint from the left big wheel (window DJ | bw) by **Rule 6**.

- Given the window is inside the cab and the cab is above the left big wheel (window IN cab ∧ cab AB |bw), we can derive that the window is above the left big wheel (window AB |bw) by Rule 7.
- Since the smokestack is to the northeast of the body and the body is to the north of the left big wheel (smokestack NE body \land body NT rbw), we can derive that the smokestack is above the right big wheel (smokestack AB rbw) by **Rule 12**.
- Given the left big wheel is to the west of the right big wheel and the right big wheel is to the west of the left small wheel (|bw WTrbw ∧ rbw WT|sw), we can derive that the left big wheel is to the west of the left small wheel (|bw WT|sw) by **Rule 4**. Furthermore, we can infer that the left big wheel is to the left of the left small wheel (|bw LT|sw) by **Rule 5**.
- Since the cab is to the left of the body and the body is externally connected to the right big wheel, and the right big wheel is to the left of the left small wheel (cab LT body \land body EC rbw \land rbw LT lsw, rbw LT lsw is derived from rbw WT lsw from Rule 5), we can derive that the left big wheel is to the west of the left small wheel (lbw WT lsw) by Rule 4. Furthermore, we can deduce that the cab is to the left of the left small wheel (cab LT lsw) by Rule 14.

The above derived relations are not complete, i.e., there are many other relations which are derivable from the given relations.




Figure 5: A Locomotive Image and Salient Objects

Depending on the data models we can either use *metadata* (data about data) or *attributes* (associated with objects in an object-oriented DBMS) to capture the semantics of images and such semantics include object spatial properties. As discussed before, we assume that some basic spatial relations are generated a priori either by image processing algorithms or manually, or by a hybrid mechanism. These relations are usually stored as metadata or object attributes and will be used by the query subsystem for efficient query processing. Together with content-based indexing, the availability of metadata or object attributes avoids the invocation of the expensive image processing algorithms each time a query is processed. Metadata or object attributes may not be definite in the sense that it is possible to have more than one relation between two objects. Furthermore they may not be *complete* or may not be necessary to be complete in the sense that not all the spatial relations are explicitly captured by the metadata or object attributes. There are two major reasons that cause such incompleteness². First, it could be impossible for existing image processing algorithms to recognize all the objects and their relations. Second, those implied relations may not be stored explicitly in order to save space. Saving space is particularly attractive²⁰ in a distributed environment where the metadata or object attributes are stored at the user sites with limited storage facilities, while the actual images may be stored in remote image archives. The query subsystem executed at the user sites uses the metadata or object attributes to determine the images that need to be retrieved from the remote sites.

6 Conclusions

In this paper we have introduced a unified representation of spatial objects for both topological and directional relations. Such a representation is based on Allen's temporal interval algebra. We have extended the most frequently used four directional relations into twelve directional relations, i.e., adding *southwest*, *southeast*, *northwest*, *northeast*, *left*, *right*, *left*, *above*, and *below*. Six topological relations which are adapted from Egenhofer's eight topological relations are discussed in our system. One major contribution of this paper is to have a complete and formal definition of these heterogeneous relations. Another major contribution is to introduce a set of rules to deduce other heterogeneous relations from existing directional and topological relations and prove the correctness of these inference rules. For example, if there are A north of B, and B overlap C, and C north of D, then we have A above D. Possible applications are also discussed.

It is straightforward to extend our work into three dimensional space if

we only consider two relations in_front_of and behind as in². For instance, we could have the following:

A in_front_of $B \Leftrightarrow A_z \{b, m\} B_z$ and A behind $B \Leftrightarrow A_z \{bi, mi\} B_z$ where A_z and B_z are the interval projections over the Z-axis of three dimensional space. Then, the set of inference rules can be extended. In order to gain some insightful experience we will integrate these inference rules into our prototype of a video database, based on the Common Video Object Tree model, using a locally developed object-oriented DBMS.

Acknowledgments

This research is supported by a grant from the Canadian Institute for Telecommunications Research (CITR) under the Network of Centres of Excellence (NCE) program of the Government of Canada.

References

- D. A. Randell, Z. Cui, and A. Cohn. A spatial logic based on regions and connection. In Proc. of the 3rd Int'l Conf. on Principles of Knowledge Representation and Reasoning, pages 165—176, Cambridge, MA, 1992. Morgan Kaufmann.
- P. Sistla, C. Yu, and R. Haddack. Reasoning about spatial relationships in picture retrieval systems. In Proc. of the 20th Int'l Conf. on Very Large Data Bases, pages 570-581, 1994.
- 3. D. Papadias and T. Sellis. The qualitative representation of spatial knowledge in two-dimensional space. The VLDB Journal (Special Issue on Spatial Databases), 4:100-138, 1994.
- 4. M. Egenhofer. Spatial SQL: A query and presentation language. *IEEE Transactions on Knowledge and Data Engineering*, 6(1):86-95, 1994.
- D. Papadias, Y. Theodoridis, T. Sellis, and M. J. Egenhofer. Topological relations in the world of minimum bounding rectangles: A study with Rtrees. In Proc. of ACM SIGMOD Int'l Conf. on Management of Data, pages 92-103, San Jose, CA, May 1995.
- J. Sharma and D. M. Flewelling. Inferences from combined knowledge about topology and directions. In Proc. of 4th Int'l Symposium on Large Spatial Databases, pages 279-291, Portland, Maine, USA, August 1995.
- M. Grigni, D. Papadias, and C. Papadimitriou. Topological inference. In Proc. of the 14th Int'l Joint Conf. on Artificial Intelligence, pages 901-906, 1995.

- A. Mukerjee and G. Joe. A qualitative model for space. In Proc. of the 8th AAAI, pages 721-727, Boston, MA, July 1990.
- C. Freksa. Conceptual neighborhood and its role in temporal and spatial reasoning. In Proc. of the IMACS Workshop on Decision Support Systems and Qualitative Reasoning, pages 181-187, Amsterdam, 1991.
- 10. J. F. Allen. Maintaining knowledge about temporal intervals. Communications of ACM, 26(11):832-843, 1983.
- M. Nabil, J. Shepherd, and H. H. Ngu. 2D projection interval relationships: A symbolic representation of spatial relationships. In Proc. of 4th Int'l Symposium on Large Spatial Databases, pages 292-309, Portland, Maine, USA, August 1995.
- J. Z. Li, M. T. Ozsu, and D. Szafron. Spatial reasoning rules in multimedia management systems. Technical Report TR-96-05, Department of Computing Science, University of Alberta, March 1996.
- 13. M. Egenhofer and R. Franzosa. Point-set topological spatial relations. Int'l Journal of Geographical Information Systems, 5(2):161-174, 1991.
- A. I. Abdelmoty and B. A. El-Geresy. An intersection-based formalism for representing orientation relations in a geographic database. In Proc. of the 2nd ACM Conf. on Advances in GIS Theory, 1994.
- 15. D. Hernández. Qualitative Representation of Spatial Knowledge. Springer-Verlag, New York, 1994.
- E. Clementini, J. Sharma, and M. J. Egenhofer. Modelling topological spatial relations: Strategies for query processing. *Computers and Graphics*, 18(6):815-822, 1994.
- J. D. Ullman. Implementation of logical query language for databases. In Proc. of ACM SIGMOD Int'l Conf. on Management of Data, pages 444-444, Austin, Texas, May 1985.
- S. Tsur and C. Zaniolo. LDL: A logic based data language. In Proc. of the 12th Int'l Conf. on Very Large Data Bases, pages 33-41, Koyoto, Japan, 1986.
- V. N. Gudivada, V. V. Raghavan, and K. Vanapipat. A unified approach to data modeling and retrieval for a class of image database applications. In V. S. Subrahmanian and S. Jajodia, editors, *Multimedia Database* Systems: Issues and Research Directions, pages 37-78. 1996.
- C. T. Yu, K. Guh, D. Brill, and A. Chen. Partition strategy for distributed query processing in fast local networks. *IEEE Transactions on* Software Engineering, pages 780-793, 1989.